Hands-On

Creating Web Maps using ArcGIS Online Services

Ocean Teacher Global Academy (OTGA)

Training Course on GIS Applications for Coastal Zone Management 28 August - 01 September, 2017

N. Kiran Kumar Scientist-D & In-charge Web Based Services, INCOIS kirankumar@incois.gov.in

International Training Centre for Operational Oceanography (ITCOocean) ESSO-INCOIS, Hyderabad, India









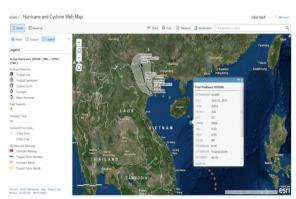






Web Map

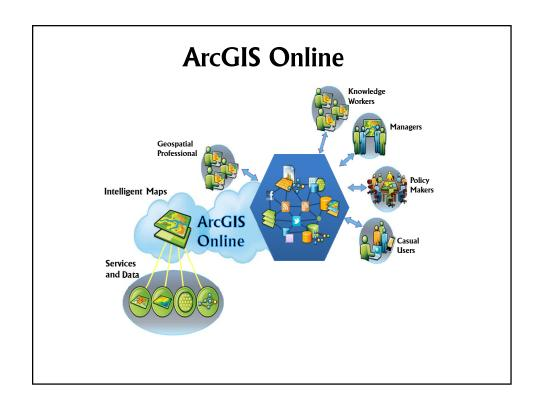
- A map stored in ArcGIS Online or Portal for ArcGIS
 - Basemap
 - Operational layers
 - Legend
 - Scalebar
 - Optional: Bookmarks
- Layers are web layers



Web Layers


Also called services

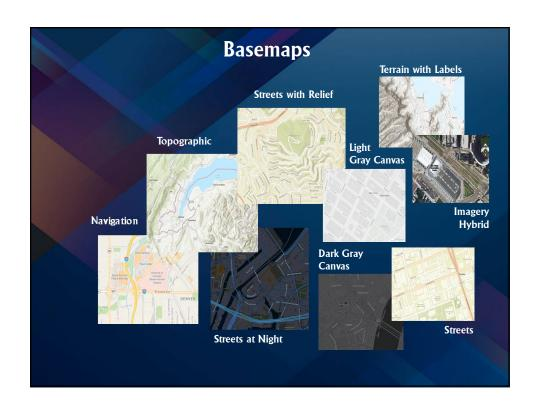
- Feature Layers
 - Streams vector features on the web
 - Allow query, visualization, and editing
- Tile Layers
 - Streams pictures of the data on the web
 - Draw fast













Hands-On Session

It's time to build your own maps

